

ZOOLOGY SEMESTER I EXCURSION 2023 NORTH BENGAL



Semester 1 Excursion Details:-

DATE -: 13.03.2024

PLACE -: B.B. COLLEGE, ASANSOL

STUDENT'S SIGNATURE -:

TEACHER'S SIGNATURE -:



Fig: Night at Sillery Gaon



Fig: Our Team at Jalsa Bungalow, Munsong Rd

CONTENTS

*	Preface	-4
*	Acknowledgement	5
*	Team Members	-6
*	Equipment	-8
*	Aim of the educational tour	-9
*	Onward journey	-10
*	Route of Voyage	.11
*	Bengal Safari	-19
*	Light Flytrap	-24
*	Quadrate	26
*	Return Journey	-28
*	My impact	-29
*	Conclusion	30

PREFACE

Francis Bacon has rightly said, "Travel is the younger sort, is a part of education, in order a part of the experience. To know the unknown and to see the unseen in natural wonder, the thirst of man as we read of 'Sindbad' in the Arabian Night Entertainment".

An educational tour or field visit (i.e., physical inspection of their life process in their natural habitat or their natural resources in a museum, research centre or farm) is now under the academic carnival of the new syllabus formed by the Post-Graduate Department of Zoology of Kazi Nazrul University since 2020-21 session, where the undergraduate honours students of Zoology are advised to submit a field report in the subject in the syllabus during semester 1 practical examination.



Fig: Lord Budda Idols at Lava Monastery, Kalimpong

ACKNOWLEDGEMENT

I am pleased to extend my sincerest thanks to our Principal Dr Amitava Basu and the Head of the Department Dr Rajrupa Ghosh for bringing forth the chance to attend this field visit.

I also pay my heartfelt thanks to our professors, Dr Rajrupa Ghosh, Dr Sangita Lahiry, Smt. Saswati Chakraborty and Sri Kaushik Mondal of our department for your kind arrangements and for providing us with every facility during the survey and for studying the animals in nature.

Last but not least I must acknowledge my classmates for their kind cooperation throughout the journey and visit.




Fig: Kanchenjunga View Point, Rhenak Forest Block

TEAM

Our excursion was to Bengal Safari Wildlife Sanctuary, Siliguri. We, the students of Zoology Department of Kazi Nazrul University and our teachers were involved in this excursion of semester 1.

On our excursion, the members were

- 1. 32 students
- 2. 4 teachers

Couse Name	Course Code	List of Students
Zoology	BSCZOOMJ101	 Sneha Bhattacharyya Shruti Mishra Sohini Chakraborty Sanchita Mukherjee Jasmin Akhtar Manav Saikat Paul Pritha Roy Urmi Chakraborty Shipra Dawn Upama Bauri Dolly Maji Deb Dutta Ghazala Tabassum Ajoy Kumar Soren Soumili Pailen Ananya Mondal Sayoni Halder

- Deepa Bhattacharjee
- Indrani Sil
- Mohammad Almeen Abbas
- Prity Upadhyay
- Prashant Kumar
- Nityam Nilay
- Debraj Mondal
- Tapabrata Maji
- Soumen Das
- Bikash Nunia
- Rishika Bauri
- Tanushree Bauri
- Vijay Kumar
- Deep Murmu



Our team at Bengal Safari, Jalpaiguri

EQUIPMENTS

1. FOR OUTDOOR WORK

- a. Field notebook
- b. Camera
- c. Binocular

2. <u>SAFETY EQUIPMENT</u>

- a. Essential medicine
- b. Bandages
- c. Torch
- d. Sunglasses



Fig: Camera positioned at Kanchenjunga View Point

AIM OF EDUCATIONAL TOUR

- 1. Observation of the behaviour of the animal
- 2. Idea about the natural habitat of the animal
- 3. Sequential study of ecosystem
- 4. To know the food habitat of animals
- 5. To make an idea of endangered species if any
- 6. To study about insects and plants diversification
- 7. To correlate bookish knowledge with practical experience
- 8. To study the conversation method if any and the economic importance of animals
- 9. It also provides a sense of proportion of equality and friendships

ONWARD JOURNEY

The places for our zoological excursion were Bengal Safari and Zoological Sanctuary, Siliguri. With God's blessings, we started our journey on 27th November from Asansol station at 4:50 pm by Asansol -Bardhamman Local train and reached Bardhamman station by 7:00 pm. Then we had to wait there for a while and we all enjoyed our little snacks and photo sessions. The next part of our train journey started when the Kanchankanya Express arrived at Bardhamman Station by 10:22 pm.

The next morning i.e., 28th November at 10:30 am, we reached our destination New Mal Junction. Then we left the station and started our journey to Sillerygaon. On the way, we were taken to a viewpoint from where Kanchanjangha were seen. We were thrilled amidst nature, and the hit of fresh air calmed our souls.

The next morning, 29th November, our morning started at 6 AM with watching the sunrise at the peak of the snow-covered mountains, and the sun flushed us with its rays. We left Sillerygaon to advance towards Ramdhura. On the way, we were taken to Jalsa Bungalow, Kalimpong and viewed the Teesta River which was quite exquisite. We then proceeded towards Chamling Homestay, Ramdhura. The roadsides were covered with colourful flowers which was the cherry on top with all the mountain roads. The sunset from the hotel's balcony was worth watching.

The next day, 30th November, our day started witnessing the sleeping Buddha on the mountaintop. After breakfast, we seated ourselves in the car and went towards Kolakham. We then got down to watch the famous Lava Monastery and learned about the traditions and culture practised there. The car stopped again on the way with our looking towards the beautiful Changey Falls. With the professors' guidance and care, we went down and were mesmerised by the fall. The clear water, the calmness, and the soothing sound of the fall took our breath away. Then we proceeded towards Kolakham.

On the last day, 1st December, our day started early with us leaving for Siliguri Bengal Safari Sanctuary. On our way, we enjoyed the tea gardens and the views. As we reached the main part of our excursion we all did our best to fulfill the given aim. After that, we boarded our train at New Jalpaiguri Station and said goodbye to our beautiful yet knowledgeable excursion.

ROUTE OF THE VOYAGE

<u> </u>			
27th November & 28th November			
Asansol station >> Bardhamman station >> New Mal Station			
28 th November			
New Mal >> Kanchanjangha view point >> Sillerygaon			
29 th November			
Sillerygaon >> Teesta View Point >> Ramdhura			
30 th November			
Ramdhura >> Lava Monastery >> Changey Falls >> Kolakham			
1 st December			
Kolakham >> Bengal Safari, Siliguri >> New Jalpaiguri Station			
2 nd December			
New Jalpaiguri Station >> Bardhamman Junction >> Asansol Junction			

Train Journey: -

We started our journey from Asansol Junction at 4:50 pm on 27th November, 2023.

We reached the Bardhamman Junction by Asansol- Bardhamman Local.

Then by Kanchankanya Express which arrived at 10:22 pm at Bardhamman Junction, we reached New Mal Junction by the next morning (28th November) at 10:30 AM.



Fig: Asansol Junction



Fig: New Mal Junction

DAY-02

Kanchenjunga View point

Kanchenjunga is the third-highest mountain in the world. Its summit lies at 8,586 m (28,169 ft) in a section of the Himalayas, the Kangchenjunga Himal, which is bounded in the west by the Tamur River, in the north by the Lhonak River and Jongsang La, and in the east by the Teesta River. It lies in the border region between Nepal and Sikkim state of India, with three of the five peaks, namely Main, Central and South, directly on the border, and the peaks West and Kangbachen in Nepal's Taplejung District.

Sillerygaon Homestay

We stayed in Sillerygaon homestay overnight. Sillery Gaon is a small village near Pedong in the Kalimpong_district of West Bengal. This mesmeric village is situated at an altitude of 6000ft from the sea level. This place offers an incomparable view of mount Kanchenjunga and it's allied peaks.




Fig: Kanchenjunga as viewed from Rhenak Forest Block



Fig: Kanchenjunga as viewed from Sillery Gaon



Fig: View of Sillery Gaon




Fig: Beautiful scenery from homestay at Sillery Gaon

DAY-03

Teesta river:

Teesta is a 414km long river with total drainage area of 12,540 sq.km, flowing through India and Bangladesh. Teesta basin receives major part of its rainfall during the South-West monsoon period. That is the presence of very fine grained rock particles that are the size of slit generated by mechanical grinding of the bedrock. Another inference points to the Teesta's rich inclusion of two minerals:

limestone and dolomite. Both tend to give water a green blue tinge.

Chamling Homestay, Ramdhura:

We stayed in Ramdhura for a night. It's speciality is that it faces Mount Kanchanjuga, surrounded by pine forests and Chinchona plantations. The roadsides were decorated with colourful flowers. All together, everything looked heavenly.




Fig: Teesta River as viewed from Jalsa Bungalow, Munsong Rd




Fig: Mountain Ranges captured at Chamling Homestay,
Ramdhura



Fig: Chamling Homestay, Ramdhura

Lava Monastery:

The monastery is located in Lava, Kalimpong district in the Indian state of West Bengal. It sits just beside the Neora Reservoir, and serves as a gateway to the Neora Valley National Park. It is at a distance of about 32 km (19.9 mi) from Kalimpong.



Fig: Lava Monastery, Kalimpong

Changey Falls:

The waterfall sits at an elevation of 2,200 m (7,218 ft) and is situated at a distance of about 4 km (2.5 mi) from Kolakham and 10 km (6.2 mi) from the hamlet of Lava in Kalimpong district, West Bengal



Fig: Changey Waterfall, Lava Rd

After Changey Falls, we reached Kolakham and in those wooden fancy rooms, we stayed for a night. It is a small village in Kolbong Forest within the Neora Valley. We enjoyed playing uno and engaged ourselves in bonfires and music.

Fig: Sunrise at Kolakham





Fig: Tea Gardens on the way to Safari

Bengal Safari

Bengal Safari Park, situated within the verdant forested area of Mahananda Wildlife Sanctuary is the first animal safari park of North Bengal region. It is located on the Sevoke road at a distance of 8km from Siliguri. Bengal Safari Park was inaugurated by the CM Mamata Banerjee on 21st Jan 2016 to boost the tourism of North Bengal.

Surrounded with luxuriant forest of Sal trees, Bengal Safari Park with its 700arce land gives closure toward wild side of North Bengal region. Visitors can spots wild animals like sambar deer, jungle fowl, wild boars, rhinoceros, spotted deer, and Royal Bengal of tiger during their visit of Bengal Safari Park. Presently there are two safaris conducted in Bengal Safari Park herbivore safari, and carnivore safari. With a nominal fee of 50rs (subject to change) for jungle safari and 30rs (subject to change) for entry fee, tourists can spot and observe wild animals in their natural habitat at Bengal Safari Park.



Fig: Our team at the entrance of Bengal Safari

Animals we spotted:

Spotted Deer (Asix axis)-:



Fig: Spotted deer captured at safari

The spotted deer, or chital, is the most common deer species in Indian forests. With a lifespan of about 20 to 30 years, it stands at about 35 inches tall and weighs about 187 pounds. The deer's golden-rufus colouring is speckled with white spots, and it has a white underbelly. Its curved, three-pronged antlers extend nearly 3 feet and shed each year.

Asiatic Black Bear (Ursus thibetanus) -:



Fig: Asiatic Black
Bear captured while
roaming around the
forest

The Asiatic black bear is a bear of medium to large size with a large rounded head and small eyes. It has large ears which are farther apart than those of an American black bear. Its body is heavy, and its legs are strong and thick with broad paws. It walks on the soles of its feet, as humans do. It has a short tail that can hardly be seen under its long, coarse coat. Its fur is black with a "V" shape of light beige to white on its chest, a small beige to white crescent on its throat, and a small white spot on its chin. Its muzzle is white.

LEOPARD(Panthera paradus)-:



Fig: Leopard captured under captivity

The leopard (*Panthera pardus*) is one of the five extant species in the genus Panthera. It has a pale yellowish to dark golden fur with dark spots grouped in rosettes. Its body is slender and muscular reaching a length of 92–183 cm (36–72 in) with a 66–102 cm (26–40 in) long tail and a shoulder height of 60–70 cm (24–28 in). Males typically weigh 30.9–72 kg (68–159 lb), and females 20.5–43 kg (45–95 lb).

Tiger(Panthera tigris)-:



Fig: Tiger captured while marking its territory

The tiger (Panthera tigris) is the largest living cat species and a member of the genus Panthera. It is most recognisable for its dark vertical stripes on orange fur with a white underside. An apex predator, it primarily preys on ungulates, such as deer and wild boar. It is territorial and generally, a solitary but social predator, requiring large contiguous areas of habitat to support its requirements for prey and rearing of its offspring. Tiger cubs stay with their mother for about two years and then become independent, leaving their mother's home range establish their own.

Marsh Crocodile (Crocodylus palustris)-:



Fig: Marsh Crocodile spotted near a water body

The marsh crocodile, also known as the mugger crocodile (*Crocodylus palustris*), is a species of crocodile found in South Asia. It inhabits freshwater habitats such as rivers, lakes, and marshes. Marsh crocodiles are medium-sized and have a broad snout. They are opportunistic predators, feeding on fish, amphibians, and small mammals. These crocodiles are known for their ability to tolerate a variety of environments, including both salt and fresh water. Conservation efforts are in place to protect this species, as they face threats from habitat loss and human-wildlife conflict.

Javan Lutung (Trachypithecus auratus) -:



Fig: Javan Lutung captured while sitting near the fence

The Javan lutung, also known as the ebony lutung or Javan langur (Trachypithecus auratus), is species of Old World monkey native to Java, Indonesia. These primates for their known striking appearance, characterized by black fur with a silver or white-coloured mane around their face. They are arboreal and spend much of their time in trees, where they feed on leaves, fruits, and other plant materials. Javan Lutungs live in social groups, and their populations are primarily threatened by habitat loss due to deforestation. Conservation efforts aim to protect their natural habitats and raise awareness about the importance of preserving these unique primates.

Peacock(Pavo cristatus)-:



Fig: Peacock spotted while sitting on a tree branch

Peacock, is any of three species of resplendent birds of the pheasant family, Phasianidae (order Galliformes). Strictly, the male is a peacock, and the female is a peahen; both are peafowl. The two recognisable most species peafowl are the blue, or Indian, peacock (Pavo cristatus), of India and Sri Lanka, and the green, Javanese peacock (*P.muticus*), found from Myanmar (Burma) to Java.

Macaw(Ara sp.)-:



Fig: Two Macaws spotted while sitting with each other

Macaws (Ara sp.) are a group of New World parrots that are longtailed and often colourful. They are native to Central South and America. with various species inhabiting different regions. Macaws are popular as pets but are also found in the wild, living in diverse habitats such as rainforests. woodlands. and savannas. Conservation efforts are crucial for many macaw species, as they face threats like habitat loss and illegal pet trade.

LIGHT FLYTRAP

Collection of material and sorting:

The specimens collected for present study comprise larvae pupae and adults of biting midges. They were procured from different locations of study area. The adults of biting midges had been trapped from different habitats and its vicinities using different types of light traps like, open tray type, UV light trap and sweeping net and also from rearing the juveniles. Traces of glacial acetic acid were used in the trap as attracting and paralysing agent in case of open tray trap while cotton wool soaked in glacial acetic acid or in chloroform during the operation in other light traps.

The larvae of biting midges are very transparent, fast moving and are too small to locate in natural conditions. Different larval habitats were collected with the aid of different types of plastic and metal scoop samplers. The immature stages were sorted out in the laboratory and those from distant places were brought to the laboratory in vacuum containers filled with water also been employed. The live larvae were placed in different glass vials separately for monoculture with small amount of water and very small amount of their habitats and the open and tightly covered with very thin net to prevent escaping and as the adults comes out, it will easily be noticed. Most of the juveniles were reared in the environment chamber.

Collecting Devices:

Different types of light traps used during the present study were-

A. Open-tray type light trap: This trap was designed by Sinha Ray et al.(1969), consists of two or three ordinary table lamps, each of 100-200 watts with their head bent down to the water level in a metallic tray measuring 30cm× 25cm × 4cm covered with a fine wire net of mesh per sq.cm containing trace amount of glacial acetic acid asattracting and killing agent. It is also known as water pan trap which is usually a rectangular container filled with aqueous

- B. solutions of soap having no odour which may be repellent to target insects.
- C. UV light trap(PLATE I): The battery operated light trap is modified version of CDC light trap(Sudia and Chamberlain,1962). It was designed and fabricated by USIC, University of Burdwan with slight modifications to capture small dipteran flies.



Fig: Insects collected during Light Flytrap



Fig: Samples collected by Light Flytrap



Fig: Us with Sir after the conclusion of the practical

QUADRATE

QUADRATE SAMPLING-:

Quadrate is a classic tool for the study of biodiversity in ecology. The organism in a certain portion of the habitat are counted directly. A quadrate is a four-sided figure which delimits the boundaries of a sample plot. It is used to estimate population abundance (number), density

Quadrate equations: It was the population density(n) to estimate the total population(N) $N = (A/a) \times n$ A = Total area

n = Population density

N = Total population

a = area of the quadrate.

ASSUMPTIONS-:

The following assumptions are to be made:

- 1. The no. of individuals in each quadrate is counted.
- 2. The size of the quadrate is known.
- 3. The quadrate samples are representative of the study area as a whole.

ADVANTAGES-:

- 1. Easy to use and inexpensive
- 2. Suitable for study show moving animals, fast moving animals but in small groups, plants.
- 3 Applicable in field research with less care.
- 4. It needs cheap, cost effective equipment.

DISADVANTAGES-:

- 1. Not applicable for studying fast-moving animals.
- 2. Collect superficial present taxa but ignore taxa present deep inside/ buried underground.
- 3. Sometimes the taxa may be harmed if the scientist collects, only on the quadrate and not on actual field.

RETURN JOURNEY

Besides enjoying and collecting information during the excursion we also had to keep in time that the clock is still ticking and this will end soon. We gathered ample amount of memories and moments which will framed in our heart and mind. So putting a completion to our journey of 5 days we all sat on the platform seats of New Jalpaiguri Station on 1st December waiting for our train which arrived at 10:10 pm. We reached Bardhhaman Station by 8:00 am the next morning and then boarded the Bardhhaman Asansol local by which we reached Asansol.

We walked towards our home carrying a baggage of laughter, cheers and memories and with a hope of experiencing this again.



Fig: Beautiful mountains captured on the day of our return from North Bengal

MY IMPACT

Starting from the mere thought of this trip filled me with excitement. It's was My first time going on a trip with my friends. I'm a very closed-off person so this trip allowed me to make bonds with people and I'm very grateful for that. We formed immense strong bonds with our faculties, seniors and of course my friends.

As we played UNO, I found myself being comfortable with the people I never thought of being close to. This trip taught me how much joy life can bring you when surrounded by people who support you.

During this trip, I learned how to be a team player and play in a group. We took care of each other and spent the trip enjoying the fullest.

The safari was a huge statement of the trip. As a person who loves photography, I was very excited to capture all the animals present in the safari. I learned so many interesting facts about them as I clicked away.



Fig: Bonfire at night

Fig: Roommates of my first excursion



CONCLUSION

It was truly an educational tour and this excursion helped us to compare and analyse between our theoretical knowledge with the visual ones. I am really grateful and thankful to our teachers for conducting this beautiful excursion as a successful educational tour.

Every student of zoology subject should join such types of educational tour, which will give them enough knowledge and help them to cope up with the theoretical basis to practical ones.



Fig: Sillery Gaon, Kalimpong



Fig: Ramdhura, Kalimpong



Banwarilal Bhalotia College Report On Field Visit

BALLAVPUR WILDLIFE SANCTUARY &
DEER PARK, BOLPUR







Name: Sonu Kumar Shaw

Semester: IV

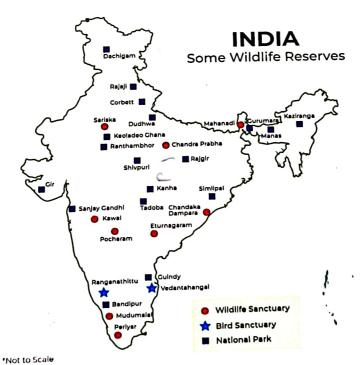
Registration No: 102221220293

Session: 2022-2023

A FIELD REPORT ON THE EDUCATIONAL EXCURSION TO BALLAVPUR WILDLIFE SANCTUARY Qu DEER PARK, ORGANISED BY THE DEPARTMENT OF ZOOLOGY









J' CONTENTO A

Topics in go man and la Page No! · Acknowledgement The slithlift aroundsoll · Introduction societal prior creme inters Our Expeditions organist plants Team Participants oztquipments, propons 2 · Study of Biodiversity. · Cheneral Motes / Wand mi a Ballaupur Mildlife Sanctuary & 1900 in o 1) Deer Park - Bolpur Field study 100 · Importance of wildlife sanctuary ober for their continuous residence? · Reference smil provo sm pape In losely down book as good sein

Acknowledgement

The cheerful presence of several in the Ballavpur Wildlife Sanctuary & Deer park Bolpur has filled our mind with full of enthusiasm and freshness. For the exciting study trip, I express my heartiest gratitude to Dr. Rajrupa Ghosh, Dr. Sangita Lahiry, Dr. Atrayee Dey, Sucheta Mondal and the staff Samar Karmokar and also the bus operator, for their continuous encourgement and also guidance. It was impossible for me to successfully complete the field study and report without their guidance & inspiration.

I am thankful to my proffessor's for his support during the field study, thanks are also due to all my batchmates of our department, my friends and family members for their continuous support for encouraging me every time and also for my future benefits I am very much greatful to them...

Introduction

and understanding of the biotic and abiotic factors are essential. As students of Zoology, we need to understand the geographical distribution of different animals, their relationship with the respective habitats and possible threats to the ecosystem, and for that we need to study the bio-

-diversity of a certain area of interest.

To study the biodiversity in its all aspects, we need to Visits areas which are full of diverse flora and fauna, for knowing and gathering information about surrounding animals and plants. People have to travel long distance in the midst of the nature and this is how the notion of the excursion i.e. field study has been emphasized. It is a good way to ensich our knowledge about the distribution of different species throughout the globe and to break free from shackle of theoretical learning. Not only that we can learnthe facts about animals, but also we can gather a lot of information regarding the biodiversity as well as biogeography of the particular space...

land sid /

property (1)



plicologgo set too sand selected planting paid

ilund rot. A ' han skym.,

in other

1 At it is

Our Expedition

On the appointed day of 16th April, 2024 we all assembled at B.B. College at 6:30 a.m and we all reached to college gate at 7:00 a.m. Then we got up SBSTC AC Bus at 7:15 a.m under the leadership of Dr. Rajrupa Chosh, Dr. Sangita Lahiry, Dr. Atrayee Dey and the staffs.

At B.B. College we felt much excited and joyful but as the bus sterted, for a moment, we had a felling of sadness as had to leave our perents, friends and fews. Very soon we could overcome the situation. During the bus journey, we had enjoyed a lot with classmates. I am very excited and enjoyed every single moment during this journey with my friends bi singing, dancing making reels, joking, playing sad games and leg pulling also.

We reached at Ballaupur Wildlife sanctuary at 10:30 am. Then, our journey begins by walking around and seeing the beauty on either side was really exciting particularly to us who have got the opportunity of havining visit to this region first time.

After having lunch, we visited to Rajbari & the nearby temple and taking pics and also we jount around it.

Then around at 8:00 p.m we started our journey again to returning to our destiny and that's all about the field trip on the educational excursion.

Teamaqued

- · Teachers:-
 - · Dr. Rajrupa Ghosh
 - · Dr. Sangita Lahiry

 - · Sucheta Mondal

- · Non-teaching staff:-
 - · Samar da

· Dr. Atragee Dey Sin levil, roils sits 11

cojsilinos.

· Students:

- · Sonu Kumar Shaw
- · Vishal Kumas
- · Manisha Singha
- Lipika Dey
- · Ankita Banerjee
- Debarati Roy
- Shalu Singh
- Roshni Saiyada
- Sana Afreen
- Faiza Airjumand
- Dinaz Khatoon
- Mehroz Fatma
- Raunak Afroze
- Rupesh Kumar Ram
- Soumyadip Mukherjee
- Tannu Bharti
- Khusbu Kumari Roy
- Kostav sadhu
- Rubi Chosh
- Anushka Layek


- rotated bun Extorn
 - Kahkashan Parween
 - Fasi Akhtar Ansari
 - Muskan Parveen
 - Anushree Mukherjeel
 - Ritika Yadav
 - Pushpa Thakur
 - Sanjana Shaw
 - Atif Zafar
 - · Hafiza.

Equipments

- · Field Note Book
- · Pen
- · Camera
- · Medication, first aid. & Anti-allergies

A Winterposter

- · Sanitizer
- · Snacks and Water
- · Towel / Jewot ·



Aim of An Educational

i) Observation of cinimal behaviour

ii) Idea about natural habitat of animal

iii) Sequential study of ecosystem

iv) To know the food habitat of animals in with

v) To make an idea about endangered species;

vi) To study behaviour, food habitat of animal in

Zoo's and in Parks.

vii) To circulate bookish knowledge with practical experience.

viii) To study about conservation method if any and economic importance of animal in farm

It also provides us the sence of pronution of equality and friendship. From this considerance, it is proposed to visit places such as Ballavpur Wildlife sanctuary and Deer park, Bolpur and study the habitats under natural condition.



"What is an Excursion? In I my to inix

An excursion is a trip usually made for educat--ional purpose. The aim of excursion is to study geographical peculiarities, biodiversity composition of a certain place. In addition travelling as a team, visiting new places, meeting new people, experiencing wildlife brings such memorable moments in a student's life that mold's the pupil's mind in the right way.

or restort plant still

intent on town 2002

It also means to:

- i) Explosing
- ii) Observation
- iii) Immersion
- iv) Enrichment

· Aim of Excursion:

To know the unknown and to see the unseenis the eternal curiosity of human beings. This curiosity is to be filled by a pleasurable trip to the heart of Wildemess. out for raybil, Hoog rood ban

At zoological excursions travel and learning go hand in hand. The world becomes our classroom and the lifeless black letters printed in our textbooks come alive in front of our eyes.

Excursion is an essential part of education which increases and supplements our knowledge.

Study of Blodiversity in the second

· Introduction:

Biodiversity is a contraction of the term biological diversity. Diversity is a concept that refers to range of Variation on differences within some set of entities. The term biodiversity, therefore, refers to describe the number variety and variability within living organisms on the earth

with my dyed present sound at sest mise

· Definition: - landsquiss sist and places it assists in a Biodiversity refers to the variability among living Organisms from all sources including terrestrial, marine, other aquatic systems and the ecological complexes of which they are a part. This includes biodiversity within species and of ecosystems on our planet - the earth.

· History :-

The term biodiversity was coined by Walter G. Rosen in national form on biodiversity, held in Washington D.C, in 1986. The proceeding of that form were edited by socio-biology Edward. O Willson, 1988 mder the title biodiversity.

· Levels of biodiversity:

The ecologists have defined biodiversity at three Levels. They are on tono milulous rot loitaring

- 1. Species diversity
- 2. Genetic diversity
- 3. Ecosystem or habitat diversity.

r. Intedestify discribid in . and con rough a soil model in

not plint for surrival.

Features:

1. Species diversity: - Species diversity of species on the globe from the familiar plants and animals to the less conspicuous fungi, bacteria, protozoans and viruses. They are the fundamental unit of biodiversity.

Features:

i. Distribution of species is not uniform across the globe; they vary from one place to another, such as, tropical rain forests have very high species diversity.

ii. Species diversity has two components:-

a, species richness:

Number of different species in an orea

b. species evenness:

It is a measure of the toxa distribution of individuals among total species occupying a given area

2. Genetic diversity:

It represents the variation in the genetic compo--sition of individuals within and among species. The differences present either in alleles, in entire genes or in chromosomal structures.

features:-

- i. Genetic diversity is the basis of the variety of life on earth.
- is. A species with more genetic diversity has an increased potential for evolution and has a greater potential for survival.

3. Ecosystem or Habitat diversity:

Habitat diversity refers to the great variety of ecosystems which make up habitats or communities in Which the organisms live.

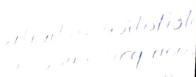
Features:

- 1. It describes the number of niches, tropic levels, and various ecological process that sustain energy flow, food webs and recycling of nutrients.
- ii. It depends on the physical characteristics of the environment, diversity of species present and the interaction of species between each other and with their physical environment.

Note:

When genetic biodiversity increases than both diversity increases.









opa, pantasti Medik opa

General Notes

Biodiversity refers to the variety of life on Earth, encompassing all living organisms, their genetic diversity, and the ecosystems they inhabit.

In the context of a "Wild life sanctuary", biodiversity takes center stage. These protected areas serve as vital havens for diverse flora and fauna. Within their boundaries, you'll find a rich tapestry of species — ranging from majestic tigers and elusive leopards to vibrant butterflies and ancient trees.

Mildlife sanctuaries play a crucial role in preserving biodiversity by providing safe habitats, safeguarding enclangered species, and promoting ecological balance. They serve as living laboratories for scientific research, education, and conservation efforts. As visitors step into these natural realms, they connect with the essence of biodiversity - the intricate web of life that sustains our planet.

* Wildlife sanctuary field visit:

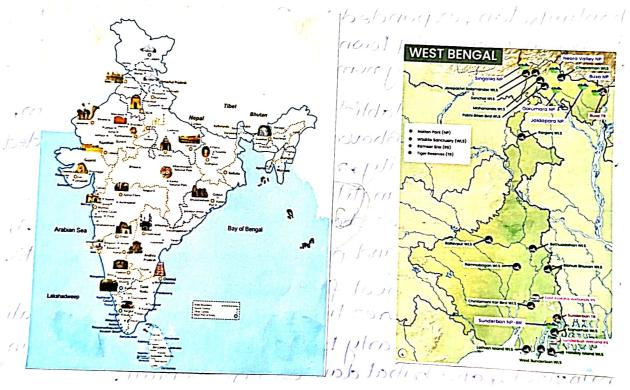
- · A wildlife sanctuary field visit offers an opportunity to explore a protected area where animals are safe-quarded in their natural habitats.
- Managed by wildlife authorities or conservation
 organizations, these sancturies prioritize the well-being of animals, ensuring their comfort and protect-ing their surroundings.
- · Hunting, poaching, and other exploitative activities are strictly prohibited, and human presence is limited to minimize disturbances.

* Wildlife Sanctuaries in India: · India has a rich biodiversity and takes significant steps in preserving its natural heritage.

· Jim Corbett National Park, Known for its majestic Bengal tigers, is India's oldest national park.

· Kaziranga National park, a UNESCO world Heritage

Site, is home to the endangered one-horned orbinoceros. · Periyar Mildlife sanctuary, famous for its elephant herds, offers breathtaking views of the western Chats.





* About Shantiniketan:

Shantiniketan, a town near Bolpur, West Bengal, was founded by Maharshi Debendranath Tagore in 1862. While on a hoat journey, he discovered a scenic landscape and decided to plant saplings and build a house, naming it shantiniketan, meaning "abode"

In 1863, he established on Ashram and became the initiator of the Brahmo Samaj, a religious reform movement.

- Shantiniketan, expanded by Rabindranath Tagore, is now a university town known as Visva-Bharati. University, attracting numerous visitors annually.
- In 1901, Tagore established Brahmacharya Ashram, Latter called Patha Bhavana, and in 1921, he founded Visua Bharti University, recognized as a central University and an institute of national importance in 1951. The campus showcases splendid sculptures, frescoes, murals, and paintings by renowned artists.
- Poush Mela, an annual fair and festival held in shantiniketan, features live performances of Bengali minstrels, and tribal dances like Santali.










t (del cogreduit i projet i pr





and the second of the second



Ballaupur Wildlife Sanctuary - A Mesmerizing Deer Park in Bolpur, West Bengal:

A trip to the Ballaupur wildlife sanctuary is a great adventure if you are seeking tranquility. With its gorgeous forest cover, a big waterway network, and an abundance of animals and migratory birds, Sultanpur National park will be your companion. With that said, without further ado. Let us learn a little more about the jungle.

* The Ballaupur Wildlife Sanctuary:

- Shantiniketan's Ballaupur Abhayaranya is yet another. On july 11th, 1977, the deer park was opened to the public. This reserved forest was established on about 700 acres of lush land with a range of plants such as creatures such as Krishna Sar, peacock, rabbit, mongoose, fox, snake, and various birds.
- · Ballaupur wildlife sanctuary is one of the most. well liked tourist spot, where the people from various parts of India and West Bengal visit and enjoy the tour to forest land and the deer.
- The Ballaupur Wildlife sanctuary is home to various deer species and numerous migratory birds during winter, including lesser whistlings, Pihtails and Teals.
- · Visitors can explore the entire sanctuary on foot and observe wildlife from strategically located watchtowers

- · Located in Santiniketan, this wildlife sanctuary spans 200 hectares and is known for its successful deer Conservation efforts. * Location: Ballaupur, Santiniketan, Bolpur, Birbhum district; Mest Bengal, India. * Nearest city: " " " " " " I de l'est de monte en l'engle Bolpur Santiniketan land user na lande la Coordinates: in const of a country 23.685011° N 87.653021°E: Or to look and a printer * Area: · Proplet see to an low 1 2 square Kilometres (0.77 sq mi) (10 and 1 and 10 state) * Established: 1977 born plusselsions will proportion as to * Flora: . russilet his is and silled The sanctuary has dense local vegetation of Sal, Akashmoni, sishoo, cashevonut, Amlaki, Bahera and Haritakirostono gilloto socionici The sanctuary has a deer conservation park which is home to a large number of deer including jackals, forces and a variety of water birds. · It is home to three large lakes which hosts a large. number of migratory birds every year.
- It has an average elevation of 56 meters.

 It is also known as Deer Park!

* Elevation: Al ca (docots of coderous).

The Deer Pork - Bolpur:

Deer Park is the name given to Balaupur Wildlife sanctuary. It is located within the 'Khoai' region, which features a big woodland and a mique bird. sanctuary with numerous deer's.

- · Bhadra Wildlife sanctuary and Tiger Reserve in Bolpur, Birbhum district, boasts lush green forests and attracts numerous birds during the cold season.
- The sanctuary is home to various deer species, I have including cheethal deer and Blackbucks as well as foxes, jackals and monkeys.
- The area is known for its three waterways, which attract migratory and seasonal birds.
- · Visitors can enjoy the scenic beauty and observe wildlife from a watchtower.
- The Bolper subdivision of the Birbhum district is notable for its tush field and red soil.

People flock to Bhadra wildlife sanctuary and ...
Tiger reserve because of the beautiful green forest and its evergreen beauty.

Numerous birds (named in Bengali dialect) such as balihans, morals, pandubi, meterians, jalpipi, titir, and machinanga, as well as harnbill, pockard, gadwall, shoveller, pintail, egret and multitudes of other migrating birds flock here during the cold season (November to March) in the massive adjacent pond beside the Deer park.

When they fly to their nests at sunset, the Scene is breathtaking. * Climate:-

During summer, the temperature can shoot well above 410°C (104'F) and in winters it can drop around 10°C (50'F). The annual average rainfall is 1,212 milimetres (47.7 in), mostly in the monsoon months (June to October).









Importance of wildlife sanctuary

There are a number of reasons for establishing wildlife Sanctuaries. Some of the reasons are listed below:

• The wildlife sanctuaries are established to protect the endangered species.

ofn(n1)

- It is quite difficult to always relocate the animals from their natural habitat, therefore, protecting them in their natural environment is advantageous.
- The endangered species are especially monitored in the wildlife sanctuaries. If they reproduce and grow in humber while under protection, few specimens can be kept for breeding in the conservation parks for their survival.
- · Biologist activities and researches are permitted in the wildlife sanctuaries so that they can learn about the animals living there.
- · A few sancturies take in injured and abandoned animals and rehabilitate them to health before releasing them in forest.
- · Wildlife sanctuaries preserve the endangered specie and protect them from humans and predators.

* Protection of Endangered Species: ??

Many species of plants and animals are on the verge of extinction. such creatures are conserved in the wildlife sanctuaries. Various sanctuaries have been established such as the fleurieu peninsula sanctuary is maintained to protect sheoak habitat for glossy black cockations.

* Conservation of Biodiversity:

The landowners of a wildlife sanctuary are involved opin: - your that tour put to diet it to extent

- · Production and distribution of electricity.
- · Horticulture, grazing and farming enterprises
- · Wine production
- · Organic horticulture

or found and and white thisters of


* Ecotourism: - har, butten a loss Many sanctuaries are involved in ecotourism. They offer accommodation, tour quides, nature walks, etc. in all pel cavip salve ban southhing assists.

* Educational and Public use: - Desployer for so

mathe sanctuaries that are created on public land are involved in public use along with the conservation of biodiversity. For e.g., golf courses, picnic greas, lakes for boating and swimming.

Thus, we know that a wildlife sanctuary is one of the finest ways of preserving the endangered Species.

Hence, for the study and exploring idea of students there has museums to.



Precautions to take when visiting wildlife sanctuaries like Bolpur Deer park:

· Respect the natural habitat by not littering, feeding, disturbing wildlife, and sticking to the designated paths.

· Follow the instructions provided by park authorities and guides for your safety and the preservation of the environment.

· Carry essentials like water, food, a first aid kit, Sunscreen, insect repellent, and suitable clothing for tropical weather.

· Do not disturb the wildlife, even if it is harmless.

· Follow guidelines and rules given by the authorities.

· Do not smoke, as it can cause forestifixes.

. Do not play music, as it can disturb the animals.

. Do not pollute the water sources.

. Do not touch or damage the flora.

· Be quite and peaceful, and enjoy the moment.



* Observation:

Inlildlife observation is the practice of noting the presence of animals in a specific location and time, for research or recreation.

When observing wildlife in a sanctuary, it's important to be respectful and ethical:

· Awareness:

Keep the location of rare, threatened, or endan--gered species a secret.

· Silence:

Mos no it II. it in it hospoolset Don't shoot imitate birdsong, or mimic animal safety zone:

Mountain a safe distance between yourself and bas of the animal.

Don't feed animals: above some

Feeding animals can alter their natural behaviour, cause malnutrition, disease, and even death.

· Don't force animals: sall pet to servere

If an animal flees, Inn't approach it







(25)

Conclusion

Inhibitife sanctuaries serve as guardians of our natural heritage, ensuring the survival of countless species and preserving the delicate balance of ecosystems. By protecting endangered species, conserving biodiversity, promoting ecotourism, and implementing conservation measures, these sanctuaries play a crucial role in safeguarding our planet's biological treasures. It is our collective responsibility to support and respect these sanctuaries, ensuring a harmonious coexistence between humans and wildlife for generations to come.

OVENIED A

Our visit to Bolpur Deer Park was an enriching and enlightening experience.

The park's sevene surroundings and diverse wildlife, including spotted deer, blackbucks, and various bird species, left us in aux

lale were impressed by the park's conservation efforts and the dedication of the staff in maintaining a matural habitat for the animals.

Our observation of the deer park's ecosystem reinforced the importance of protected areas in preserving biodiversity.

The visited served as a remineder of the beauty and significance of wildlife conservation and the need to protect these natural treasures for future generations...

This special trip will remain evergreen in my memory as long as I live on this,



ort papar to and a

5 1 1 25 5;

Informació le oly l



Siender-billed Ofiole

plicesum) , moneral & . . b . àliane . Y San plicesuils sua sautours : Aillelites

100. 100400.1107/1000.5190000







Reference

". The Book of India Birds" by Salim Ali

ii. Wikipedia

iii. Mebsite references;

a) "Ballaupur Wildlife Sanctuary"

b) "Deer Park - Bolpur"
West Bengal forest

iv. Book references:

Wildlife Sanctuaries of West Bengal" by - A.K. Ghosh, published by Oxford University Press, 2017.

V. Smith, J., & Brown, A. (2023).


Biodiversity and Conservation Efforts at Ballaupur Wildlife Sanctuary (Report No. 2023-01).

Wildlife Conservation Society.

Retrieved from

https://www.example.com/full-report-url.

To Dept. of Loc Transport



(29)



Group Photograph, 5th Semester (2021-2024), Sidhabari, 11th October, 2023










Primary survey, Sidhabari, 11th October, 2023









Housing structure and Primary school (From left to right)











Drinking water, Sanitation and Solar light (From left to right)





Group photographs of Landslide survey team, Semester VI, 2024, Lava, Kalimpong, West Bengal










Primary data collection, Algarah and its surroundings, dated 29/01/2024





Structural measures taken to protect landslide areas, Algarah and its surroundings, Kalimpong district, West Bengal

2.3.1 Student centric methods, such as experiential learning, participative learning and problem-solving methodologies are used for enhancing learning experiences (supportive document)

STUDY TOUR WITH UG SEMESTER V HONOURS STUDENTS CONDUCTED BY DEPARTMENT OF GEOGRAPHY (DAY SHIFT) AT BOLPUR



STUDY TOUR WITH UG SEMESTER VI HONOURS STUDENTS CONDUCTED BY DEPARTMENT OF GEOGRAPHY (DAY SHIFT) AT BISHNUPUR



STUDY TOUR WITH UG SEMESTER VI HONOURS STUDENTS CONDUCTED BY DEPARTMENT OF GEOGRAPHY (DAY SHIFT) AT SUNDARBAN



SOCIOE-CONOMIC SURVEY CONDUCTED BY UG SEMESTER V HONOURS STUDENTS DEPARTMENT OF GEOGRAPHY (DAY SHIFT) AT SAUNTAL PARA, BOLPUR



During field survey at SAUNTAL PARA



During field survey interaction with school teacher and students at primary school













WATER SOURCES AT SAUNTAL PARA













DETERMINATION OF SOCIAL DIMENSION OF DISASTER IN SUNDARBAN CONDUCTED BY UG SEMESTER VI HONOURS STUDENTS OF DEPARTMENT OF GEOGRAPHY (DAY SHIFT)

Interaction with villagers during field survey in Sundarban





SOIL SURVEY IN ONDA, BANKURA CONDUCTED BY UG SEMESTER VI HONOURS STUDENTS DEPARTMENT OF GEOGRAPHY (DAY SHIFT)







Soil Sample Collection from the Field

MANGROVE PLANTATION AT CHARGHERI SUNDARBAN CONDUCTED BY UG SEMESTER VI HONOURS STUDENTS DEPARTMENT OF GEOGRAPHY (DAY SHIFT) In collaboration with PURBASHA ECO HELPLINE SOCIETY



Mangrove Plantation at Chargheri, Sundarban by the students with Mangrove Army to build shield against cyclones in Sunderbans



Awareness Programme on Sanitary Napkin Use and Hygiene for Mangrove Army at Chargheri Village, Sundarban